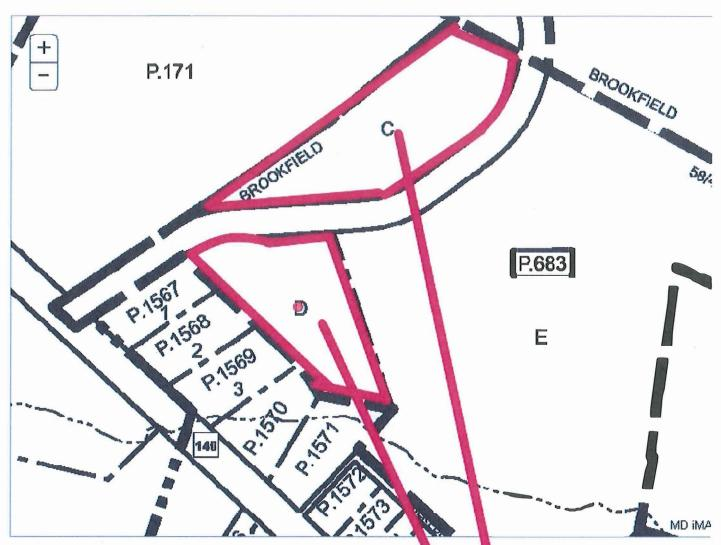
Exhibit A





The information shown on this map has been compiled from deed descriptions and plats and is not property support. The map should not be used for legal descriptions. Users noting errors are urged to notify the Maryland Department of Planning Mapping, 11 W. Prester, Street, Daltimore MD 21201.

If a plat for a property is needed, contact the local Land Records office where the property is located. Pies are also vailable online through the Maryland State Archives at <u>www.plats.net(http://www.plats.net)</u>.

Property maps provided courtesy of the Maryland Department of Planning.

For more information on electronic mapping applications, visit the Maryland Department of Planning web site at <u>http://planning.maryland.gov/Pages/OurProducts/OurProducts.aspx (http://planning.maryland.gov/Pages/OurProducts/OurProducts.aspx)</u>.

Subject Properties

Exhibit B-1

ZONING CONSIDERATIONS/RECOMMENDATIONS

1. West Main at Timbermill Drive

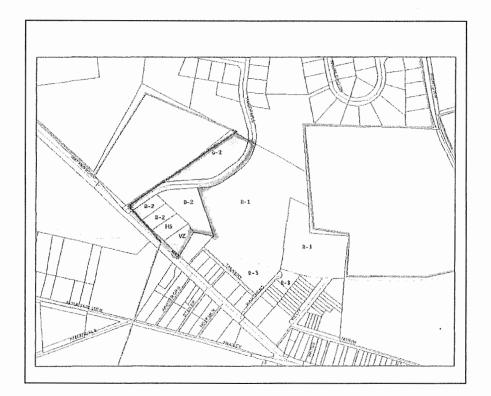
Existing Zoning: Mix of B-2, HS, R-1, R-3

R-1 contains stormwater pond for Brookfield

R-3 contains condominiums and small amount of vacant land

H-S Highway Services is very limited in allowed uses

Existing tap potential: 10



2009 Plan Recommendation:

B-2 Commercial as shown. Leave R-1 & R-3

Potential taps: 10

- Creates commercial opportunity without possibility of high-density residential.
- This part of W. Main is suited to both auto and pedestrian access. Nearby subdivisions could benefit from convenient retail.

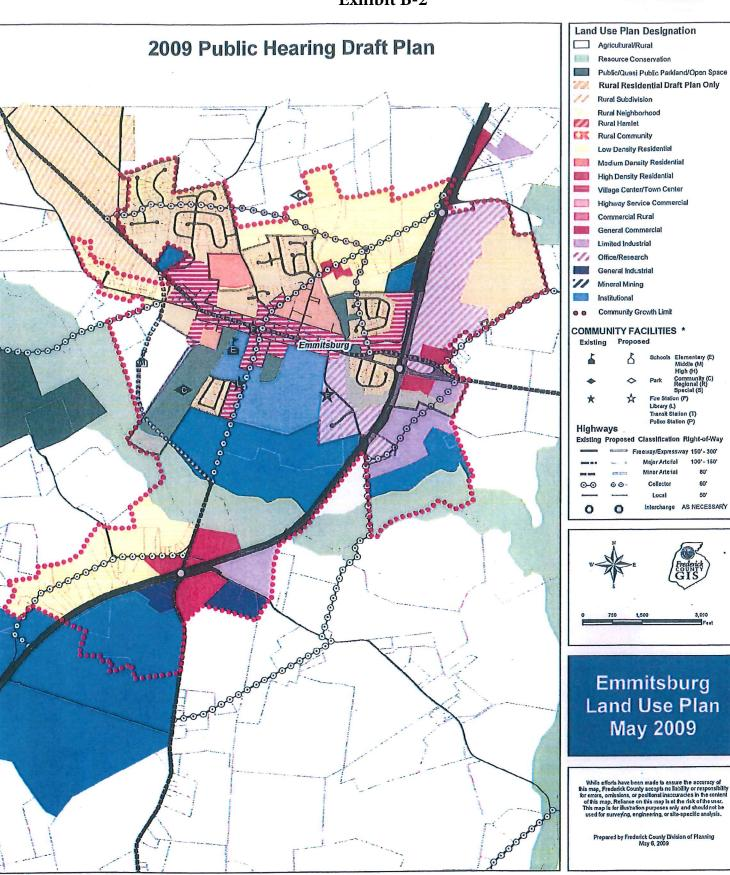
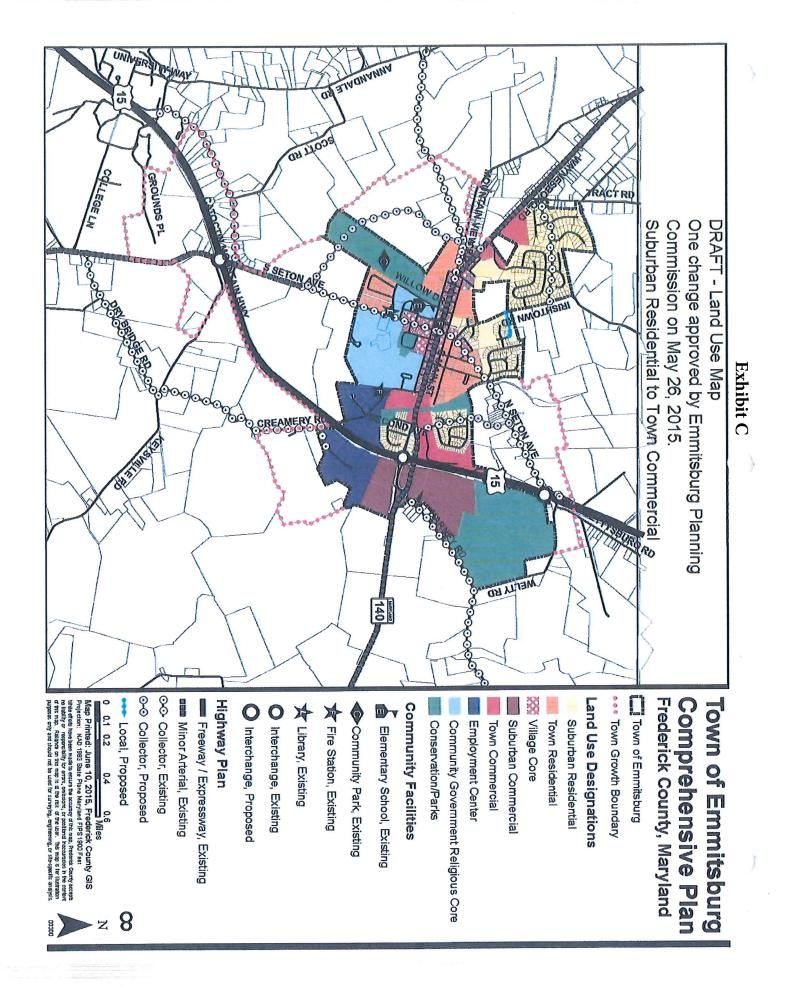


Exhibit B-2



(Town of Emmitsburg Zoning Frederick County, Maryland	 Town of Emmitsburg Zoning Districts R-1- Low Density Residential R-2- Medium Density Residential R-2- Medium Density Residential R-2- Medium Density Residential R-2- Medium Density Residential R-2- Village Zone B-1- Neighborhood Business B-2- General Business B-2- General Business B-2- General Business C-R- Conservation-Recreation OS- Open Space 	0 0.1 0.2 0.4 0 0.1 0.2 0.4 Macs Macs Macs Macs Marce Marce Marce Macs Macs Marce Marce Marce Macs Marce Marce Marce Macs Marce Marce Marce Marce Marce Marce Marce
Exhibit D		THE REPORT OF TH	CREAMERY RD SETOWAVE
(SCOTT RU

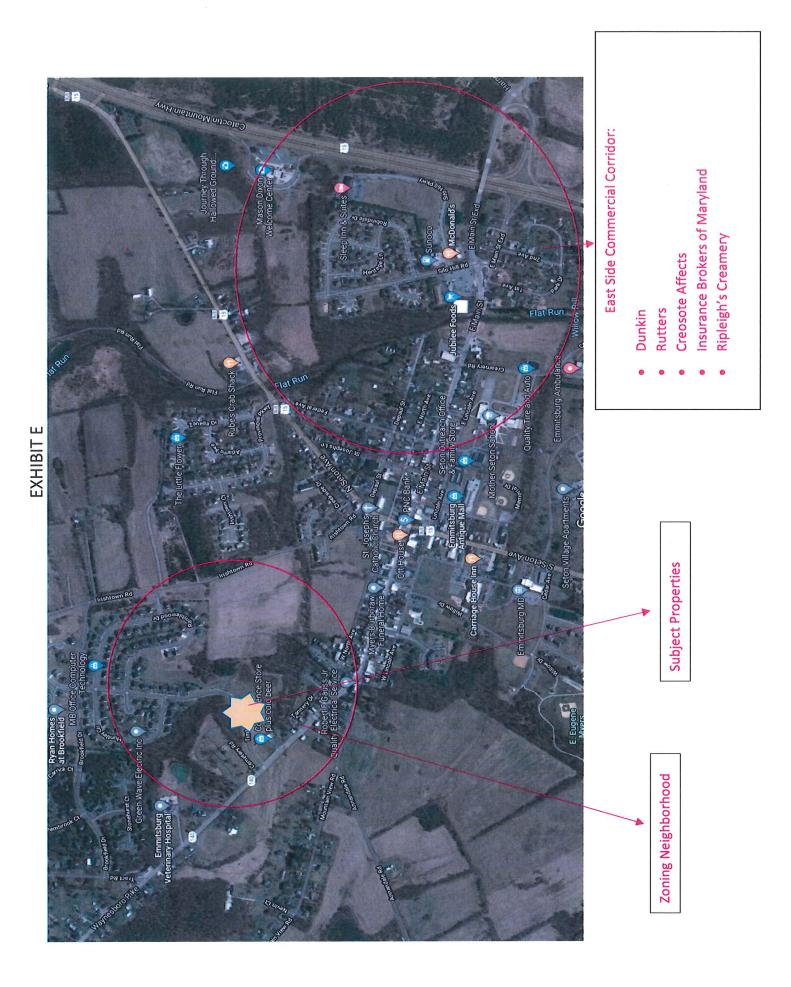
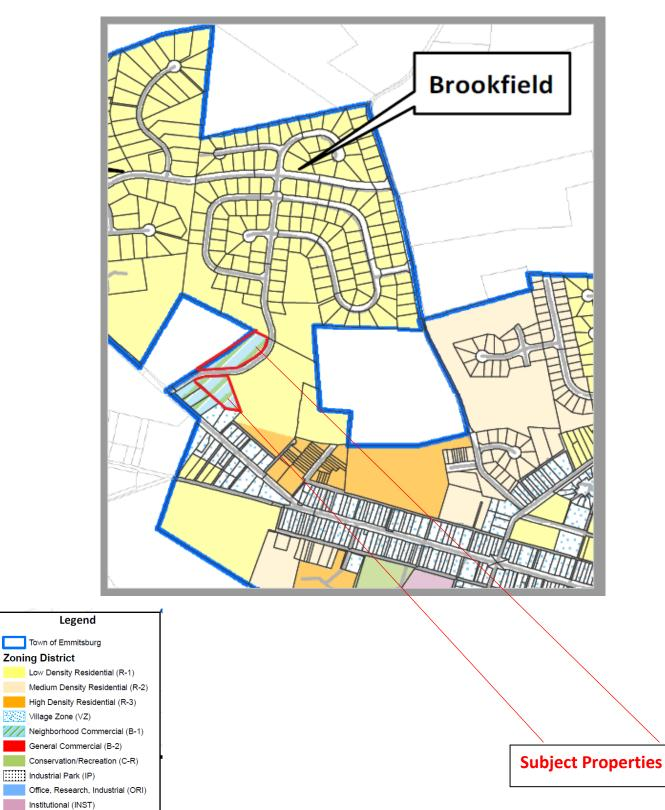


Exhibit F

Town of Emmitsburg: 2021 Zoning Map



1,600 Feet

Exhibit G

